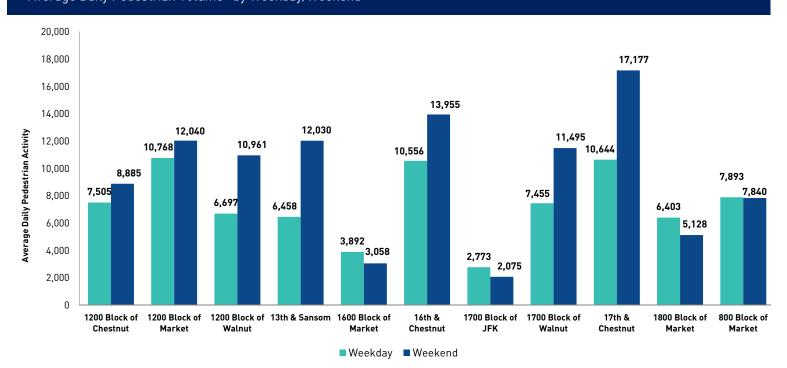
CENTER CITY REPORTS: PEDESTRIAN COUNTS

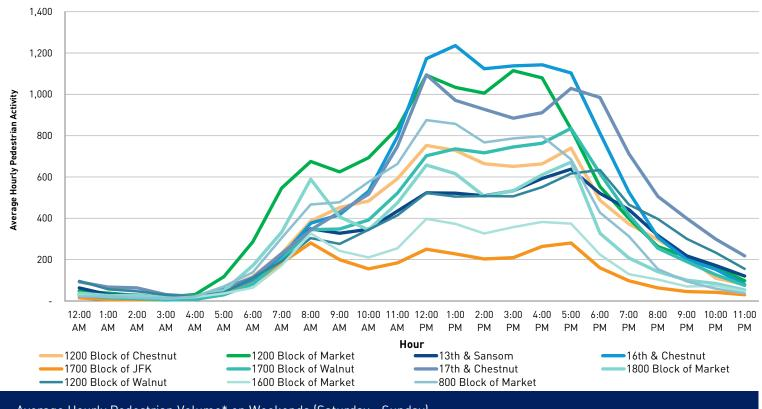
Average Daily Pedestrian Volume* by Location (Monday - Sunday) ARCH ST **JFK BLVD 2,593** 11,096 7,879 MARKET ST 3,677 6,074 ST 12,330 11,433 7,861 CHESTNUT SANSOM ST 7,896 WALNUT ST 8,497 7,797 **BROAD ST** L6TH ST ST 17TH ST ST L3TH ST L2TH ST 08TH ST D9TH ST

Average Daily Pedestrian Volume* by Weekday/Weekend

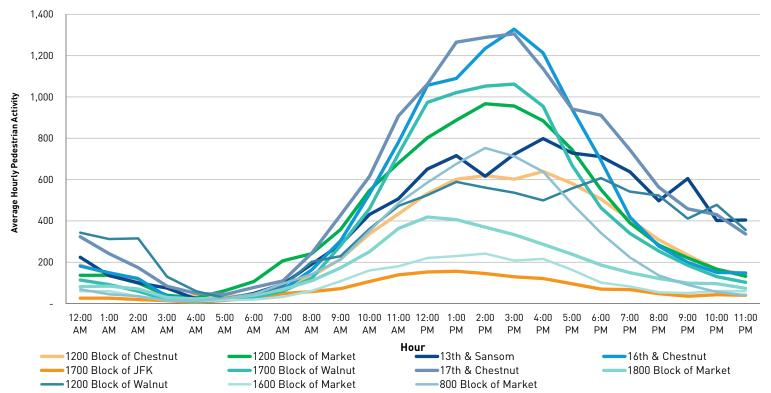


^{*}Pedestrian Volume refers to pedestrians traveling in both directions on either side of the street at the indicated locations


Average Hourly Pedestrian Volume* on Weekdays (Monday - Friday)



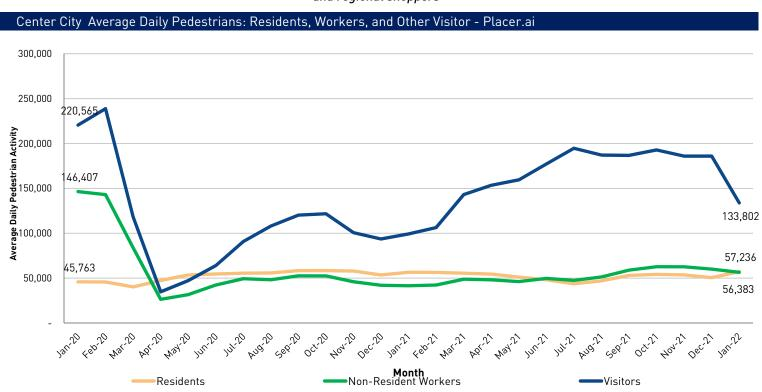
Average Hourly Pedestrian Volume* on Weekends (Saturday - Sunday)



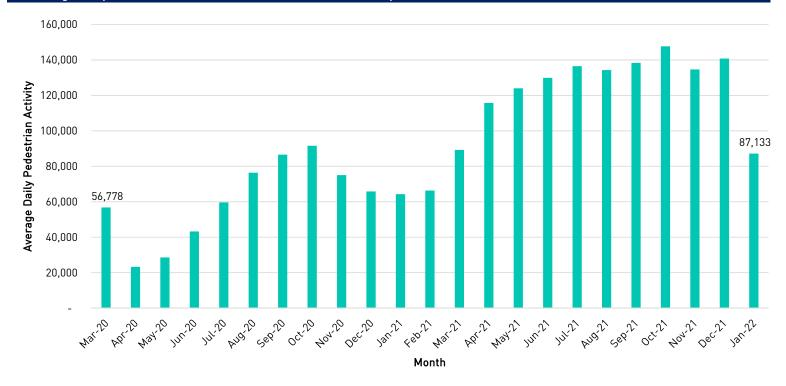
^{*}Pedestrian Volume refers to pedestrians traveling in both directions on either side of the street at the indicated locations



CCD has digital pedestrian counters at 20 locations throughout the dense core of Center City, 12.4% of the area between Vine Street and Lombard Street, river to river. Typically, this area has accounted for about 40% of all pedestrian traffic in the broader area of Center City between Vine and Lombard streets, river to river. For this larger area, CCD uses anonymized cellphone data, provided by Placer.ai, that sorts daily visitors to this larger area into three categories: residents, workers, and visitors, which includes tourists and regional shoppers



Average Daily Pedestrians At 20 Select Locations Monitored by CCD



For more information on pedestrian counts contact Lauren Smith at lsmith@centercityphila.org

Center City District | 660 Chestnut Street, Philadelphia, PA 19106 | 215.440.5500 | www.CenterCityPhila.org